Global Network / Corporate Information (as of March 1, 2017)



FURUNO (UK) LTD. FURUNO NORGE A/S FURUNO DANMARK A/S FURUNO BROADBAND SERVICE CENTER ApS FURUNO SVERIGE AB FURUNO FINLAND OY FURUNO POLSKA Sp. z o.o. FURUNO DEUTSCHLAND GmbH FURUNO EUROPE B.V. FURUNO FRANCE S.A.S. FURUNO ESPAÑA S.A. FURUNO ITALIA S.R.L.

FURUNO KYUSHU HANBAI CO., LTD. FURUNO KANSAI HANBAI CO., LTD. KYORITSU RADIO SERVICE CO., LTD. FURUNO SYSTEMS CO., LTD. FURUNO LIFEBEST CO., LTD. FURUNO SOFTECH CO., LTD. LABOTECH INTERNATIONAL CO., LTD.

FURUNO CHINA CO., LTD. FURUNO SOFTECH (DALIAN) CO., LTD. FUNOTEC (DALIAN) CO., LTD. FURUNO SHANGHAI CO., LTD. FURUNO HONG KONG CO., LTD. FURUNO KOREA CO., LTD. FURUNO SINGAPORE PTE LTD PT FURUNO ELECTRIC INDONESIA

FURUNO U.S.A., INC. FURUNO PANAMA, S.A.

Financial Highlights (Consolidated)

Years ended the last day of February

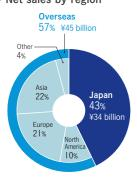
▶ Operating income / Operating income ratio

FURUNO HELLAS S.A.

FURUNO (CYPRUS) LTD FURUNO EURUS LLC



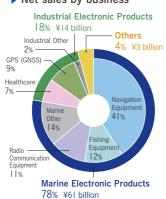
▶ Net sales by region



▶ Net income (loss) attributable to shareholders of the parent company / ROE



▶ Net sales by business



Company Outline

(as of February 28, 2017)

Company Name	FURUNO ELECTRIC CO., LTD.
Incorporated	May 23, 1951
Headquarters	9-52 Ashihara-cho, Nishinomiya City Hyogo 662-8580, Japan
Capital	¥7,534 million
Number of Employees	2,894 (consolidated)
Consolidated Sales	¥78,674 million (\$710.2 million)*
President	Yukio Furuno
Website	http://www.furuno.com

*U.S. dollar amounts represent translations of Japanese yen at the approximate exchange rate on FY2016 of 110.78 yen = U.S.\$1.

Catalog No. CA000001097



Corporate Report

Corporate Profile & CSR Report **2017** – 2018

FURUNO ELECTRIC CO., LTD.

The information in this pamphlet is current as of May 25, 2017.
 All brand and product names are registered trademarks, trademarks or service marks of their respective holders

[·] iPad and iPhone are trademarks of Apple Inc. registered in the U.S. and other countries.

Since our inception, FURUNO has been continually helping people see things that are beyond the realm of visibility. Through exhaustive research and development, we create and implement our innovative technologies to solve any problem, seen or unseen. This mentality resulted in our invention of the world's first fish finder.

However, the products FURUNO manufactures go far beyond making things visible

By making the invisible visible, we encounter new possibilities that we weren't aware of before. This not only benefits those who directly use our instruments, but it also affects the lifestyles of many people beyond them.

By looking at things from a customer's point of view, we can see the problems at hand and find new possibilities that were previously beyond the realm of visibility.

And by analyzing the way we live, FURUNO continues to create new values that are not yet visible to the human eye.

CHALLENGE the INVISIBLE.

CONTENTS

- OI President's Message / Management Principles
- 03 FURUNO's History
- 05 FURUNO's Business Fields (I) Marine Business
- 09 FURUNO's Business Fields (2) Industrial Business
- 13 CSR Initiatives
- 13 Consideration for Our Customers
- 14 Working with Suppliers
- 14 Risk Management
- 14 Environmental Consciousness
- 15 Global Network / Corporate Information

■ Editorial Policy

This report was edited to combine the FURUNO Group Corporate Profile and CSR Report to make the group's business activities easy to understand The CSR Report summarizes efforts toward societ governance and environment.

■ Period Covered

March 1, 2016 - February 28, 2017 (some content from March 2017 onward also included)

■ Scope

This report covers the activities of FURUNO Group companies, primarily those of FURUNO ELECTRIC CO., LTD. The environmental report primarily covers the environmental activities of the ISO 14001-certified Headquarters, Miki Factory, and FURLINO INT Center

PRESIDENT'S MESSAGE

Achieve better safety and peace of mind to bring about an environmentally friendly society

FURUNO ELECTRIC CO., LTD. (FURUNO) was the first company in the world to successfully commercialize a fish finder in 1948, and in the more than half century since that time, we have contributed to the progress of society and industry by offering cutting-edge, innovative electronic devices that serve customers' needs. "Contributing to the society by creating new values" is what we consider as our role in the society and this spirit is regarded as the most important value to be borne by all of our employees and is clearly stated in our management principles.

"SPC & I" embodies the basis upon which we create new values. By "Integrating" our knowledge, experience and know-how derived from our business activities together with our three technical core competencies, "Sensing", "Processing" and "Communication", we shall strive to continually provide solutions that are of value to our customers on a globe scale.

Our fields of business have extended from our main business field of the maritime industry to medical as well as ICT industries. It is our mission in our business activities to continually contribute to the society by "achieving better safety and peace of mind to bring about an environmentally friendly society", and we shall continue to strive to achieve that end.

We respectfully appreciate your thorough understanding and support.

- A company exists to serve society.
- Its management must be creative.
- The happiness of its employees comes with the growth of a company.



- Technology for Visibility
- Moving forward to the future
- Standing firm to seek creativity
- Challenging for the best
- Respecting sincerity

President Yukio Furuno

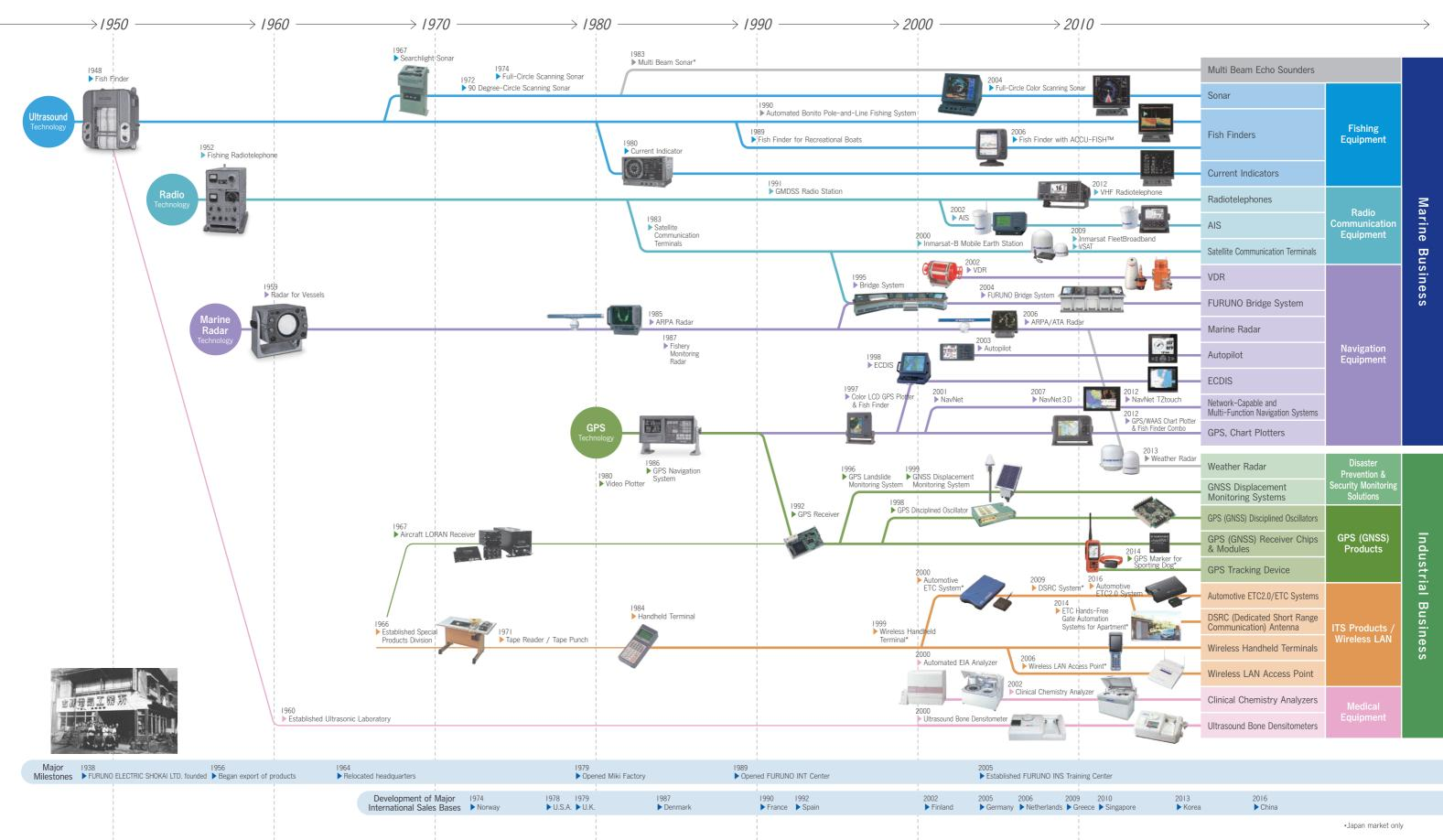


FURUNO will contribute to the development of society and industry previously invisible, using our SPC core competencies and our

by giving visual form to that accumulated know-how.



Through "Integration" of the knowledge, experience, skills, and know-how accumulated through our business activities with our three core areas of technological expertise—
"Sensing", "Processing" and "Communication"—we create solutions that are of great value to our customers.





Business Fields I

Marine Business

FURUNO equipment supports safe, worry-free navigation.

Since successfully commercializing the world's first fish finder in 1948, FURUNO has met customer needs by developing and marketing various types of navigation and communications equipment. Today, we offer equipment to ensure safety, peace of mind, and higher efficiency for a wide variety of ships, from large merchant vessels, to fishing boats and recreational boats.

Merchant Werchant Werchant Word (Voyage Data Recorder) VDR (Voyage Data Records and stores navigation data and information. This data is obtained from Merchant For Fishing Vessels (Recreational) For Recreational Boats (Government) For Government Vessels (Recreational) For Recreational Boats (Government) For Recreational Boats (Government)

Radar acts as the eyes of a ship, sending out

radio waves as a means of detecting other

vessels and obstructions in the surrounding

area. Radar allows ships to navigate safely,

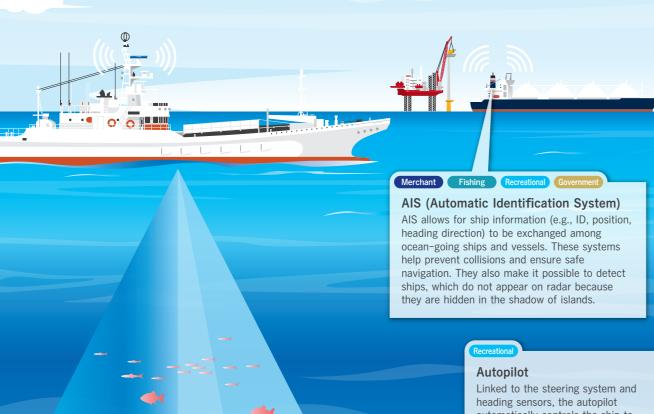
even when dense fog reduces visibility.

Radar

information. This data is obtained from onboard sensors, and can be analyzed in the event of a marine accident to pinpoint the cause and prevent further recurrence.

Satellite Communications Equipment / Service

We offer communications equipment and services employing communications satellites. This enables telephone and facsimile communication with the shore, as well as onboard connectivity to the Internet.



Linked to the steering system and heading sensors, the autopilot automatically controls the ship to maintain the course, making steering much easier for the captain.

Coastal Monitoring System

These systems monitor the sea and harbor by combining surveillance radar, surveillance cameras and other equipment. They support a broad array of applications, from wide-range surveillance for marine traffic control, to surveillance over a limited range such as fishing grounds and aquaculture areas.

Merchant Fishing Recreations GPS, Chart Plotter

Navigating in the open seas requires accurate assessment of one's current position.

GPS chart plotters pinpoint a vessel's position based on radio waves sent from GPS satellites. The position is displayed on a simplified navigational chart.

Fishing Recreationa

Fish Finder / Sonar

These systems detect fish schools using ultrasound waves, which travel in straight lines as they penetrate the water and bounce back to the original source after hitting fish, the seabed or other objects. The depth and distance to schools of fish can be calculated based on the time it takes for the ultrasound waves to return.



For safe and efficient navigation

As part of our mission to contribute to safe and efficient navigation, FURUNO offers a variety of navigation and communications equipment. These products are designed for all types and sizes of merchant vessels, carrying both people and goods. With regards to newly-built vessels, we have built up a track record and global network commensurate with our top market share. Leveraging these assets, our business spans from new vessel construction to upkeep and lifecycle maintenance and retrofitting.



Chart Radar

Displaying electronic navigational charts and radar images on the same screen is useful for collision prevention and course monitoring. Clear images are displayed in accordance with ocean conditions, thereby supporting safe, efficient navigation.



ECDIS (Electronic Chart Display and Information System)

This system supports course planning and navigation monitoring. The FURUNO ECDIS allows for smooth display switching between information from various types of equipment connected to the network. It contributes to safer and more efficient navigation by realizing natural operation based on an intuitive understanding of current conditions.




(Model FELCOM250 / 500

Inmarsat

This system provides high-speed broadband anywhere in the world. In addition to operational nmunications, it contributes significantly to crew welfare by allowing communication with

For Recreational Boats & Small Workboats



For safe and comfortable life at sea

FURUNO offers high-quality products for users of all types of recreational boats, including sport fishing boats, sailboats and yachts. While continuing to supply innovative and highly reliable products to the users of small workboats, such as coastal security vessels and tug boats, we are expanding our efforts to enhance customer value.



(NavNet T7touch)

Multi-Function Display

This device integrates everything needed for navigation at sea. It is equipped with a touchscreen that provides easy intuitive operation by using a single finger. Plotter and radar screen operations can also be performed at will.







(Model DRS4W)

Fish Finder

Among compact fish finders, the latest devices are equipped with functions such as displaying fish size with numbers or marks, and the ability to discriminate seabed composition. FURUNO digital technology renders fish images clearer and makes it easier to identify fish schools on the sea bottom and in the shallows.

1st Watch Wireless Radar

Using the wireless function an iPad or iPhone can be used to directly display radar images as well as change settings and operate the radar. The ability to check the surrounding situation from anywhere on board contributes to safe navigation.



For safe fishing and sustainable use of fishery resources

Since our founding, FURUNO has offered electronic fishing equipment to modernize and improve the efficiency of commercial fishing. FURUNO is working to develop fisheries with resource management, through the fishery consulting capability that we have previously cultivated in countries around the world, and by providing products and services that are both innovative and optimally suited for the market.



(Model FCV-1900B)

Hi-Res TruEcho CHIRP Fish Finder

Displays images in high resolution at various detection depths. This allows you to accomplish previously difficult functions such as detecting fish schools in shallow seas, as well as identifying individual fish swimming in tightly packed schools, which makes for easy identification of fish shadows.



(Model FSV-25)

Scanning Sonar

This system supports efficient operations by detecting schools of fish from a long distance as well as schools on the surface and near the sea floor. It also detects fast-moving individual fish. Additionally, it supports safe fishing boat operations by preventing marine accidents such as collisions with flotsam



Radiotelephone

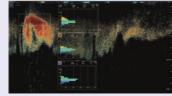
This system supports safe and efficient operations with communication capabilities for transmitting and receiving not only voice communication, but also data It also has a unit for ascertaining the real-time position of other vessels in addition to one's own vessel.

▶▶ TOPICS

High-performance fish size measurement assists with resource management, fishing and efficient operations

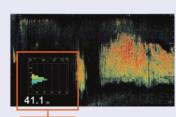
FURUNO's fish size indicator determines what sizes of fish exist in what ratios among detected schools and displays that information in easy-to-understand graphs for viewing at a glance. Being able to know both size and type of the targeted fish before fishing, contributes greatly to selective fishing and productive/efficient operations.

FURUNO's all-new high-performance fish size indicator (FCV-2100) combines FURUNO's Split Beam and TruEcho CHIRP™ technology to improve the accuracy of fish size measurement while displaying higher resolution images. With vastly improved range resolution, it is easier to discern fish outlines and determine the size of individual fish in densely packed schools within the mid-surface layer zone, or to identify single fish near the seabed.



Example of fish size graphs showing sardines

Example of fish size graphs sardines over time





07 FURUNG Corporate Report FURUNG Corporate Report 08



Business Fields II

Industrial Business

FURUNO products are at work in many areas of daily life.

Based on technology developed for marine electronic equipment, FURUNO has expanded into new fields, including medical equipment and ICT devices, such as GPS and ITS (intelligent transportation systems) products. Our aim is to realize a comfortable society with greater safety and peace of mind.

Disaster/Security Monitori

Meteorological Monitoring and Analyzing System

As an application of small marine radar, we offer compact, low-cost weather radar, which can be installed at multiple locations. The system observes rain clouds, predicts sudden localized heavy downpours, and helps to mitigate damage due to regional disasters.

Disaster/Security Monito

GPS / ITS GPS & ITS Products Medical Medical Equipment Disaster/Security Monitoring Disaster Prevention & Security Monitoring Solutions Wireless LAN Systems

GNSS Displacement Monitoring System

These systems determine displacement of features such as the earth's crust, the ground and man-made structures by using GPS (GNSS) based precision positioning technology. They are used for tasks such as monitoring volcanic activity and landslides, as well as managing safety and determining impact on the surrounding area during construction of high-rise buildings.



PS / ITS

GPS (GNSS) Disciplined Oscillator

By synchronizing the built-in oscillator with GPS, these devices generate a high-precision reference frequency and a 1-second pulse accurately synchronized with UTC (Coordinated Universal Time). They are at work in mobile phone base stations and broadcast relay stations for terrestrial digital TV.

GPS / ITS

DSRC (Dedicated Short Range Communication) System

Installed at a parking lot entrance, construction site entry gate or similar location, these systems enable exchange of vehicle information and other data with ETC systems. The result is smoother access, improved safety and enhanced security.

Clinical Chemistry Analyzer

These analyzers automatically take precise measurements of enzymes, fats, sugars, proteins and other substances in the blood.



Ultrasound Bone Densitometer

Devices that measure bone density by applying ultrasound to the heel bone, enabling quicker and safer screening than X-ray equipment



HOSPITAL

GPS / 115

Automotive ETC2.0/ETC System

These terminals allow for toll payment processing on toll roads without the need to bring the vehicle to a halt. Recently, applications have broadened to vehicle access control at parking lots and construction sites.

GPS / ITS

GPS (GNSS) Receiver

These high-precision position sensors can accurately pinpoint their current position anywhere on earth by receiving and processing signals from GPS (GNSS) satellites. These units are incorporated into automotive devices such as navigation systems, operation management terminals and car-to-car communication terminals. They are also used in mobile devices including mobile phones.



Wireless Handheld Terminal

These terminals are for central management of information and work support using a wireless LAN system. They make various kinds of work quicker and more efficient through real-time management of work status and product data at distribution warehouses, shopping centers, production sites and elsewhere.



Wireless LAN

Wireless LAN Access Point

These devices create an environment enabling wireless use of the Internet, at locations such as train stations, cafés and hotels. They allow connection to the Internet regardless of mobile carrier, resulting in growing demand at educational facilities, such as schools and private tutoring schools, as well as at hotels, tourist spots and other areas that attract tourists.

COFFEE HOUS





For a support of healthy life

We are expanding our business into the healthcare field, especially medical care, and are providing products for the early prevention of disease and monitoring treatment, utilizing the sensing technology which we have cultivated in the maritime field. Our medical products contribute to people staying healthy by minimizing healthcare costs.



Clinical Chemistry Analyzer

This analyzer contributes to early diagnosis and prevention of disease by measuring the composition of samples such as blood and urine. FURUNO provides small—to medium—sized analyzers and these product lines realize high—quality medical care while reducing the burden of introducing new equipment at healthcare facilities.






Ultrasound Bone Densitometer

This device measures bone density safely by using ultrasound. Measurement operation is simple and easy-to-use while the product itself has a compact and portable design. The device is best suited for osteoporosis screening tests and will contribute to early diagnosis of osteoporosis and reduction in medical costs.



For a safe, worry-free society

FURUNO is providing system solutions to support everyday safety and peace of mind by offering systems that predict meteorological events, such as sudden localized heavy downpours, with weather radar, and geological events such as volcanic activity and landslides using ground displacement monitoring systems.





(Model WR-2100)

Meteorological Monitoring and Analyzing System

This system provides detailed analysis of the movement speed and tracks the development of cumulonimbus clouds that bring sudden localized heavy downpours, and can display the information as a high-precision 3-dimensional observation image. The compact and lightweight design is easy to install and useful in cities for flood control measures, and in transportation management applications for railways and roads, thus contributing to a higher level of disaster preparedness.



GNSS Displacement Monitoring System

This remote automatic monitoring system measures displacement of terrain and structures over the long term. It monitors terrain displacement to help avoid danger from volcanic activity, landslides, dam/tunnel construction, and similar conditions, and ensures people's safety and security by mitigating disasters.

Communications & GNSS Solutions ETC

For a safer and more convenient society

We supply solutions for movement monitoring and time synchronization utilizing Global Navigation Satellite System (GNSS) and Dedicated Short Range Communication (DSRC) technologies. We also provide equipment for Intelligent Transportation Systems (ITS). We are expanding our business to realize a safer and more convenient society.



Automotive ETC2.0/ETC Systems*1

This device allows vehicles to pass through places such as toll gates on toll roads without stopping. With GPS built-in, it can also supply information by voice to help drivers avoid traffic congestion and drive safely.







(eRideOPUS 7)

ETC Multipurpose Use Service*1

This service utilizes the vehicle identification feature provided by automotive ETC devices to efficiently run facilities such as parking lots that control vehicle entry and exit, or for sending out information.

GPS (GNSS) Receiver Chip & Module

We offer devices that are able to receive GPS and GLONASS** signals simultaneously. They provide precise location information even in places such as metropolitan areas where radio wave can suffer interferences.



For greater comfort and safety in society

Using wireless technologies we provide product management systems along with wireless LAN access points that improve Interne connectivity. We also provide services to measure the electromagnetic compatibility of devices, supporting improvements in the safety and reliability of devices.





Wireless LAN Access Point*1

Access points are devices that enable a wireless connection to the Internet regardless of the users' mobile carrier contract. They provide a pleasant Wi-Fi environment in companies, schools, and other types of locations.

Note: This product is handled by FURUNO SYSTEMS CO., LTD.

finpad (finpad 800f)

Wireless Handheld Terminal*1

These mobile data terminals acquire data by scanning bar codes. The information gathered can then be managed centrally. They make various kinds of work faster and more efficient through the real-time management of product data at distribution warehouses, shopping centers, and other facilities.

Note: This product is handled by FURUNO SYSTEMS CO., LTD.



Electromagnetic Environment Testing Service*1

This service allows one to confirm product safety and reliability by measuring the electromagnetic compatibility of electronic devices.

Note: This product is handled by LABOTECH INTERNATIONAL CO., LTD.

*1 Japan market only *2 GLONASS — a Russian global navigation satellite system

FURUNO Corporate Report |2



Consideration for Our Customers

Providing Added Value in R&D

With "Technology for Visibility" and our expertise accumulated through years of business in our three core fields of "Sensing", "Processing" and "Communication", we provide solutions to help our customers in monitoring underwater conditions, ship surroundings, crustal movements and also people's health.

In FY2016, FURUNO developed a Fish Size Indicator that distinguishes the general size and type of fish being targeted before the start of fishing to enable selective fishing and help make operations more efficient. Also, with the proliferation of Internet technologies we are moving ahead with highly competitive products and services that utilize IoT/ICT.



Thorough Quality Management for Safety and Peace of Mind

To provide products that our customers can use with confidence. FURUNO has acquired certification under the ISO 9001 international standard for quality management systems. To ensure that our products function properly in the harshest environments, we also set our own quality standards and employ reliability assessment techniques at each stage of development. Based on such standards we are able to achieve optimal quality for the countries and regions, the environment and applications in which each product is used. Marine electronic equipment is used in an extremely hostile environment, therefore, we test the equipment under a wide range of environmental conditions including temperature, moisture, and vibration. We also perform repeated EMC testing* so customers can use our products with peace of mind.

 $\star Test$ for the possibility of electromagnetic interference with other equipment and effects on the human body



EMC testing of a radar antenna

A Global Service System for Satisfaction

FURUNO has four service centers—located in Japan, the U.S.A., Germany and Singapore—together with authorized distributors in more than 40 countries. Our online Service Management System (SMS) allows information to be shared among distributors and service centers related to equipment installation and maintenance for each vessel, which enables quick response for repairs and maintenance.



To get the maximum benefit from these systems and to contribute to safe navigation requires not only high product quality but also local guidance on proper installation, settings, and operation to optimize the equipment use. We therefore train service technicians with a comprehensive educational curriculum based on guidelines that cover all of the basic technology. Our subsidiaries outside of Japan also provide guidance to shipyards on equipment and installation procedures, and actively host seminars for customers to explain how to properly operate the equipment.

Working with Suppliers

Free Competition and Fair Trade

The FURUNO Group's Code of Conduct explicitly states: "We will comply with laws and regulations as well as social ethics of each country and region, international rules, business contracts, and internal rules." We set up opportunities for fair trade both inside and outside of Japan, and carry out procurement based on a fair evaluation from the standpoint of QCD+E (Q: Quality, C: Cost, D: Delivery time, E: Environment). Our fundamental policy is to comply with all laws and societal norms, and build relationships of mutual trust with our suppliers, based on which we strive to build and maintain healthy partnerships.



Explanation of procurement policy being given at presentation on supplier policy

Risk Management

Proper Trade Control

In order to ensure the proper implementation of security export controls aimed at maintaining international peace and security, FURUNO's President is the chief executive responsible for setting up the control system. Regarding cargo and technologies for export, we determine if anything is on a list subject to control and strictly implement screening of the prospective consumer and uses involved in each trade.

Information Security Measures

To prevent damage from cyberattacks, which have been on the rise in recent years, FURUNO has built various measures into our systems that will prevent such incidents before they occur. Nonetheless, it is difficult for system-wide measures to prevent attacks completely, so we issue security reports and conduct exercises simulating a cyberattack as ways to raise awareness and levels of caution among all individuals involved.



Environmental Consciousness

With global environmental issues becoming more serious, FURUNO considers the environment to be one of our vital management issues. The core mainstays of our environmental policy are protection of the global environment, the creation of a recycling-oriented society, and conservation of biodiversity. We are working to manufacture products that have low environmental impact and to reduce impact in our business activities in the effort to achieve sustainability in society.



[3] FURUND Corporate Report | 4